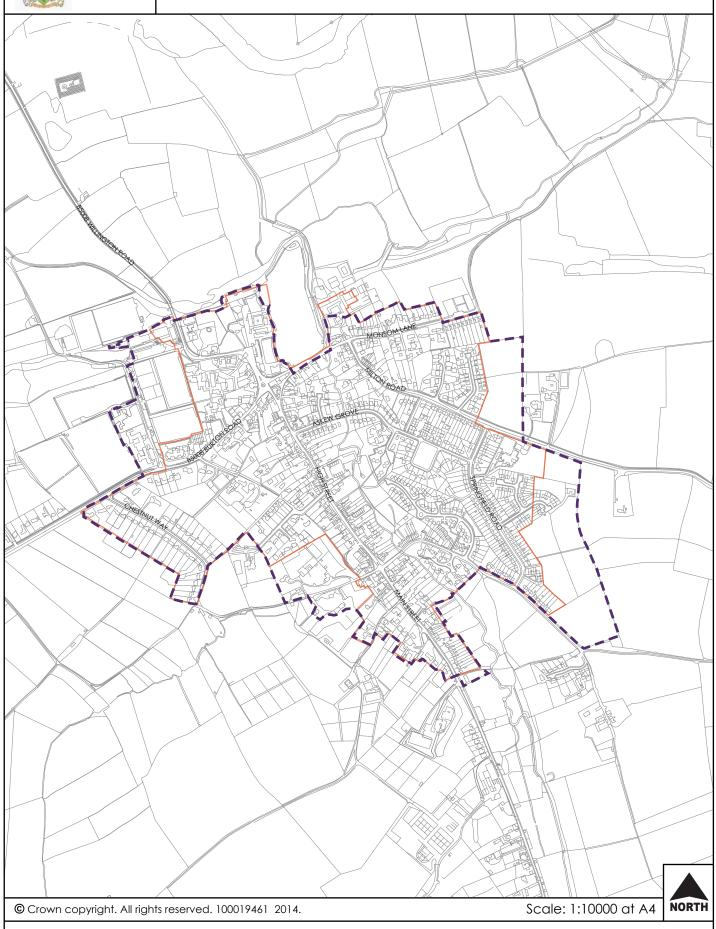


# **Repton Village Settlement Boundary**

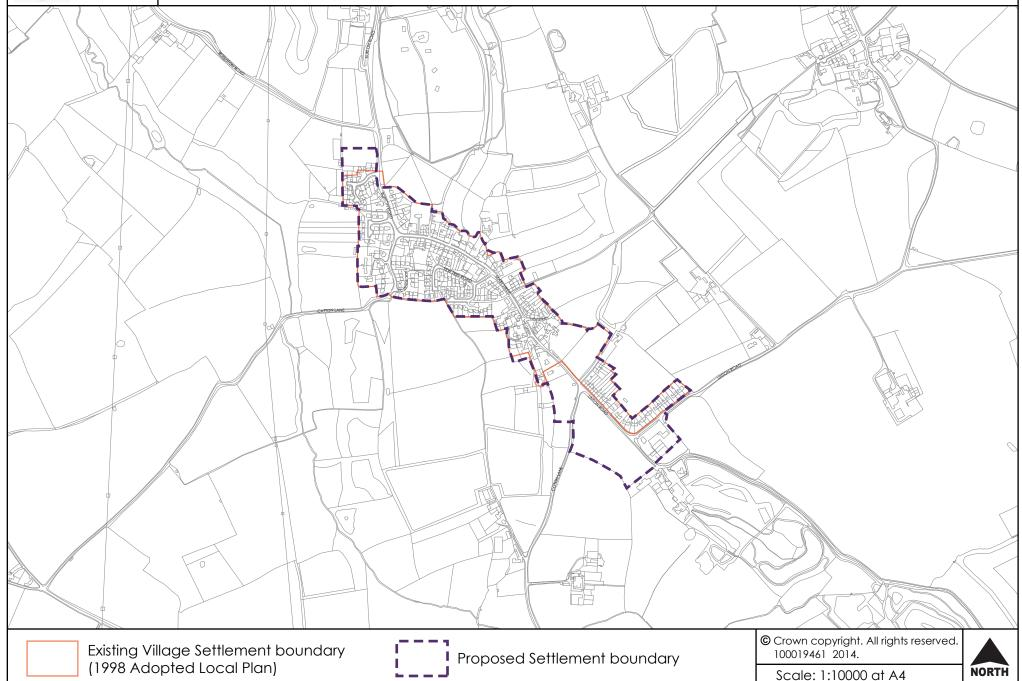


Existing Village Settlement boundary (1998 Adopted Local Plan)



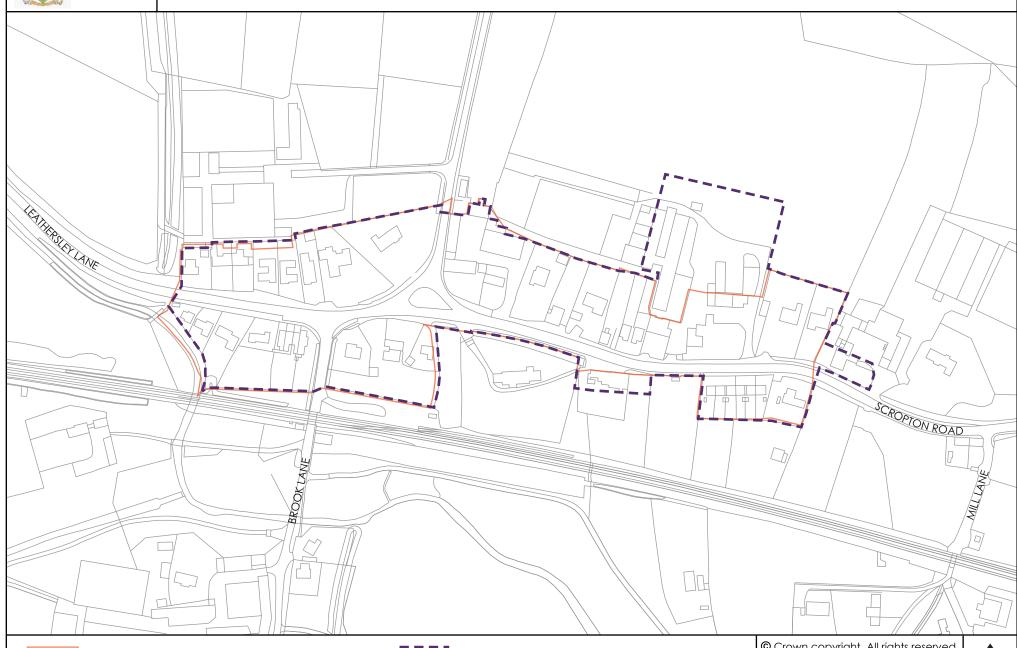


## Rosliston Village Settlement Boundary





## **Scropton Village Settlement Boundary**



Existing Village Settlement boundary (1998 Adopted Local Plan)



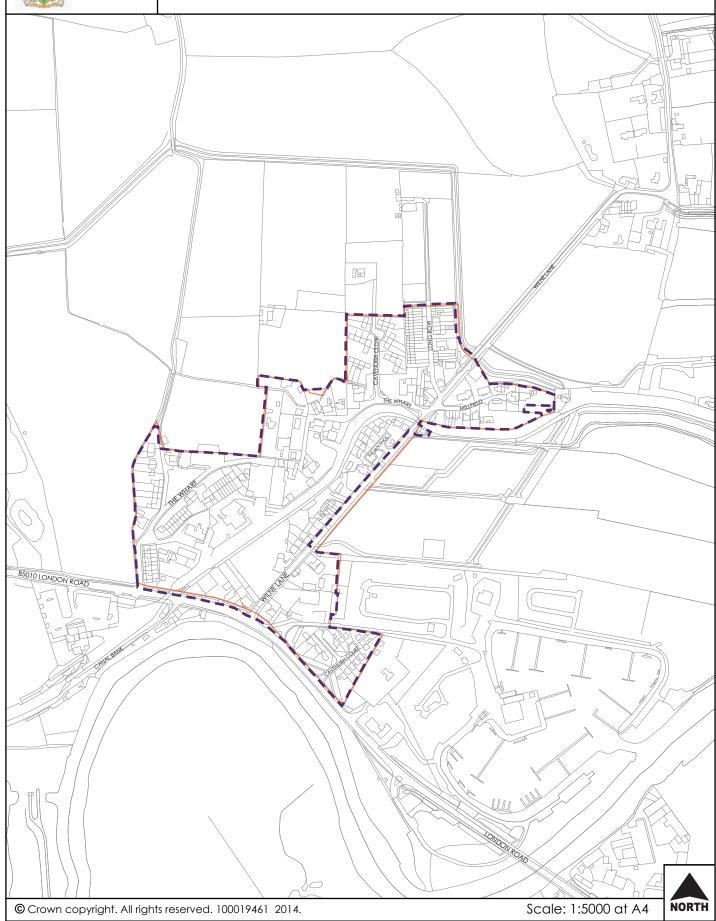
© Crown copyright. All rights reserved. 100019461 2014.

Scale: 1: 2500 at A4





# Shardlow (East) Village Settlement Boundary

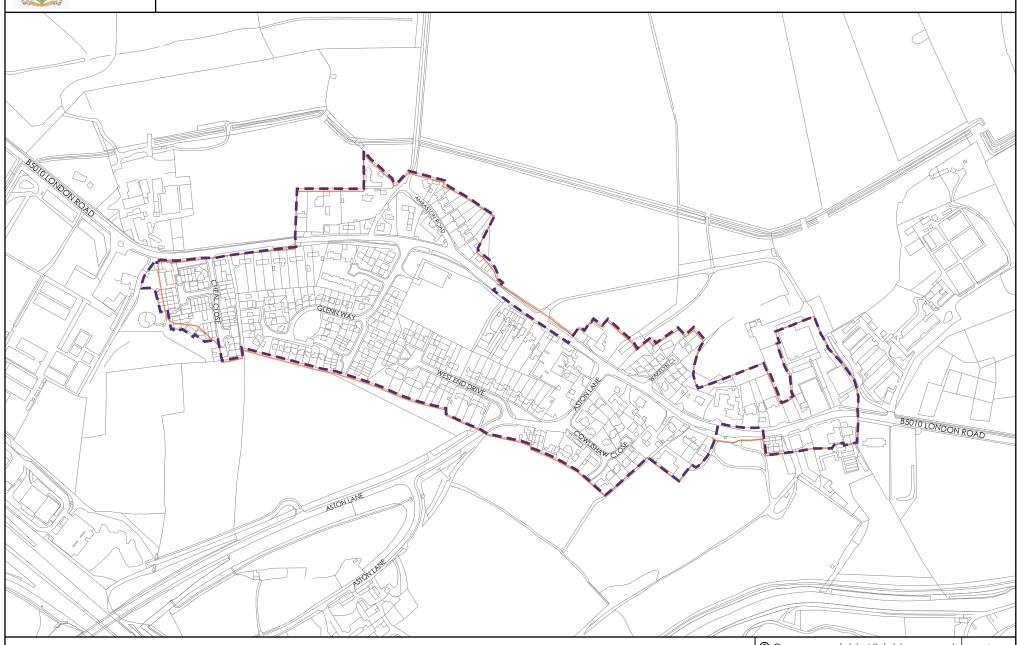


Existing Village Settlement boundary (1998 Adopted Local Plan)





## Shardlow (West) Village Settlement Boundary



Existing Village Settlement boundary (1998 Adopted Local Plan)



Proposed Settlement boundary

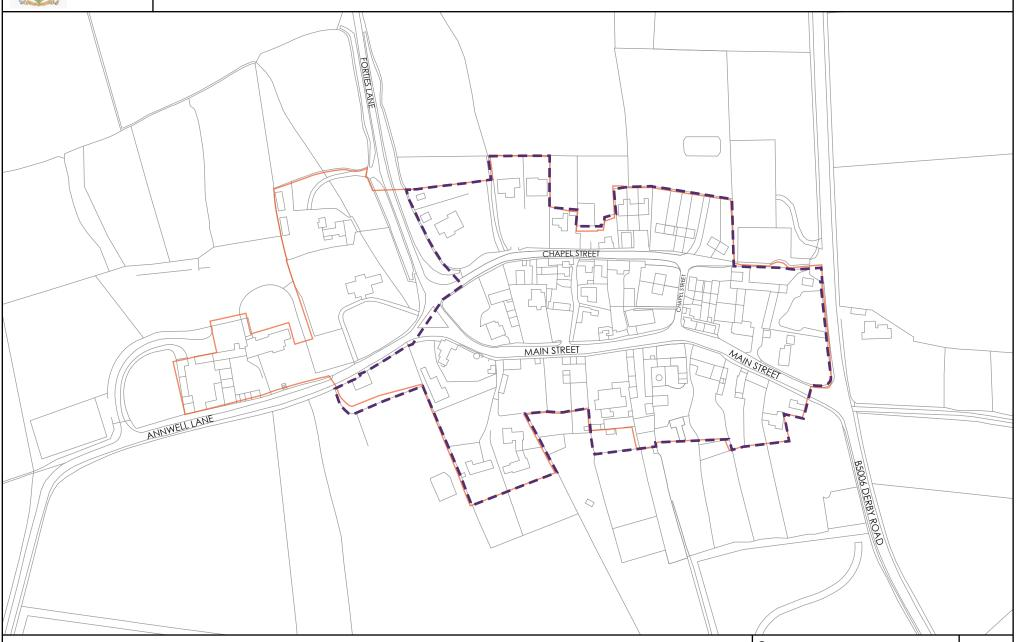
© Crown copyright. All rights reserved. 100019461 2014.

Scale: 1:5000 at A4





## Smisby Village Settlement Boundary



Existing Village Settlement boundary (1998 Adopted Local Plan)



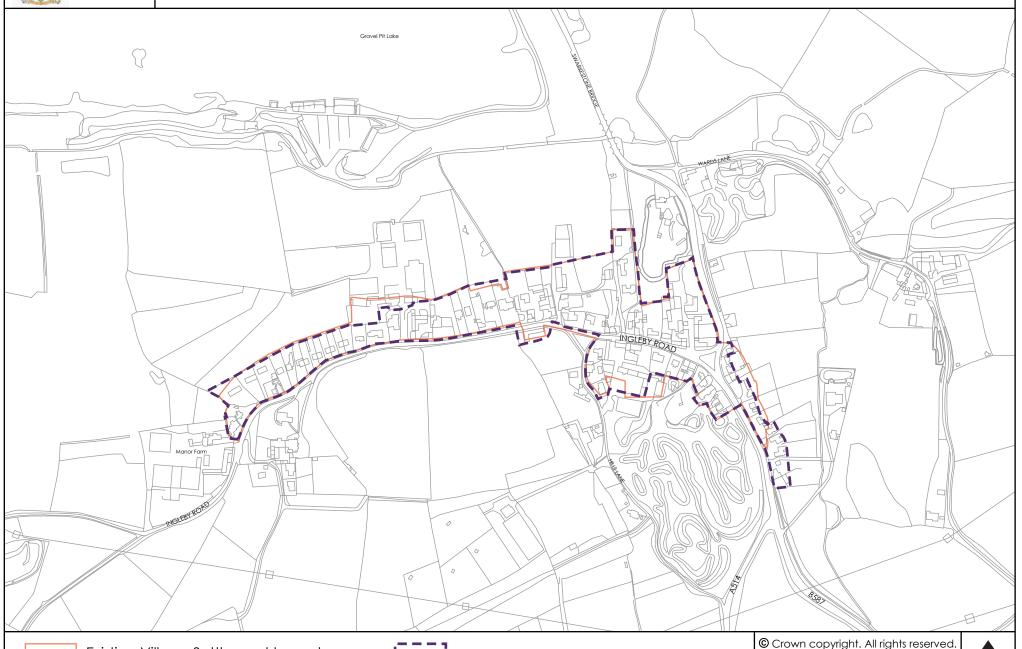
© Crown copyright. All rights reserved. 100019461 2014.

Scale: 1: 2500 at A4





## Stanton by Bridge Village Settlement Boundary



Existing Village Settlement boundary (1998 Adopted Local Plan)

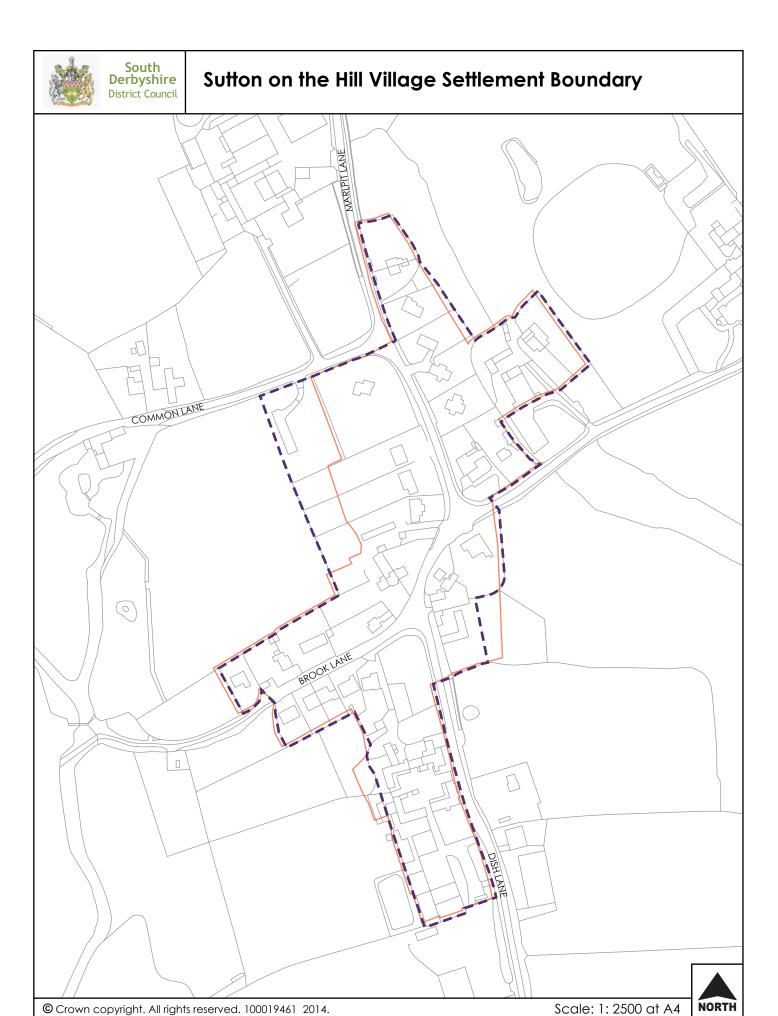


Proposed Settlement boundary

© Crown copyright. All rights reserved. 100019461 2014.

Scale: 1: 5000 at A4



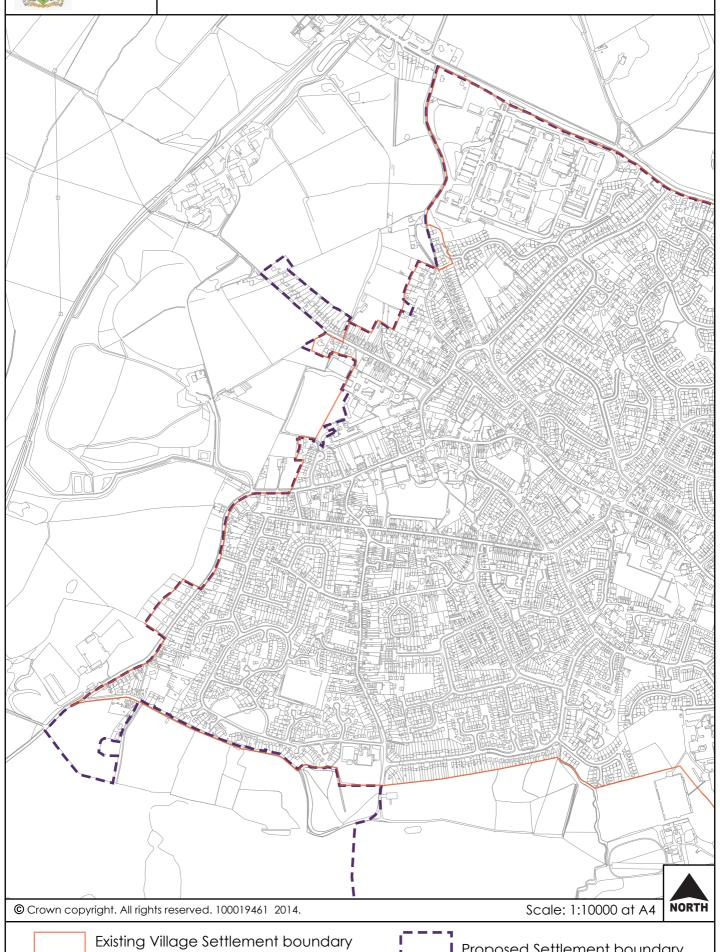


Existing Village Settlement boundary (1998 Adopted Local Plan)





#### Swadlincote Urban Area 1 Settlement Boundary

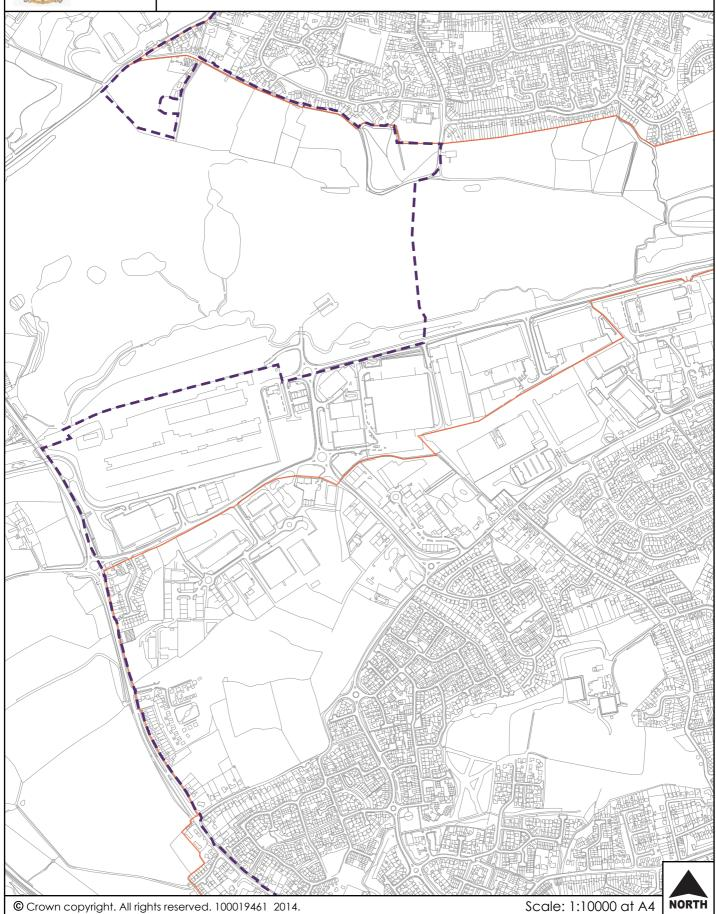


(1998 Adopted Local Plan)





## Swadlincote Urban Area (2) Settlement Boundary

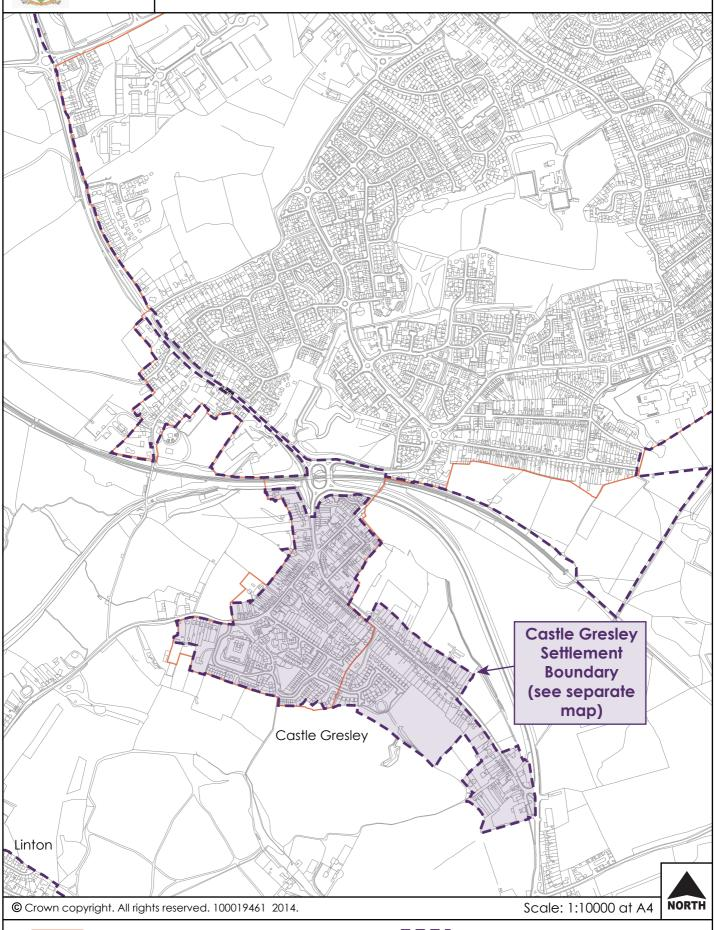


Existing Village Settlement boundary (1998 Adopted Local Plan)





#### Swadlincote Urban Area (3) Settlement Boundary

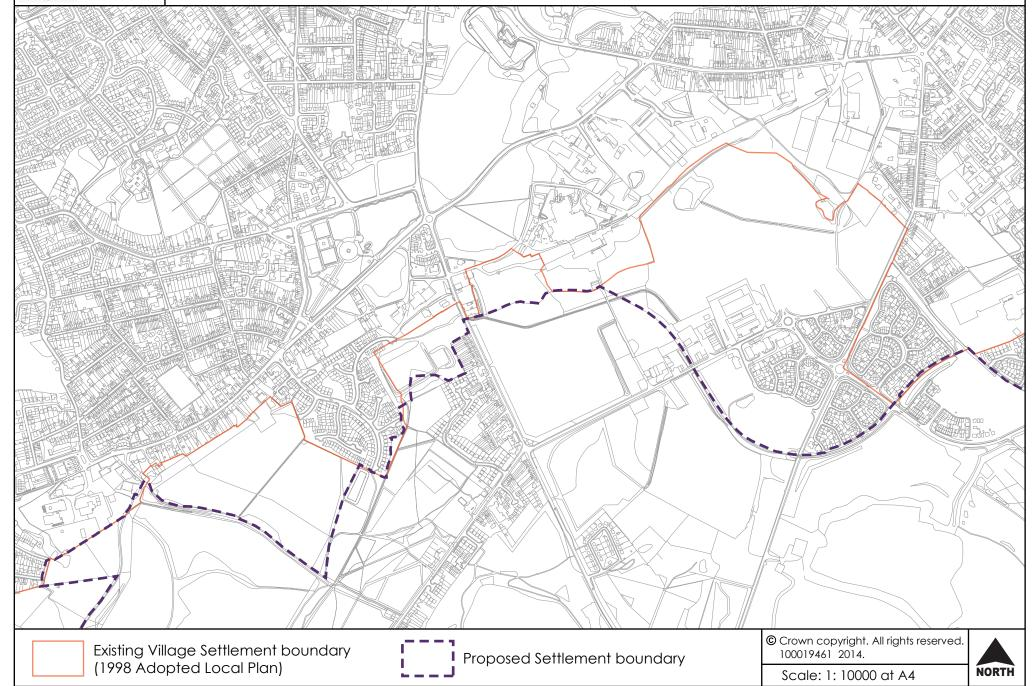


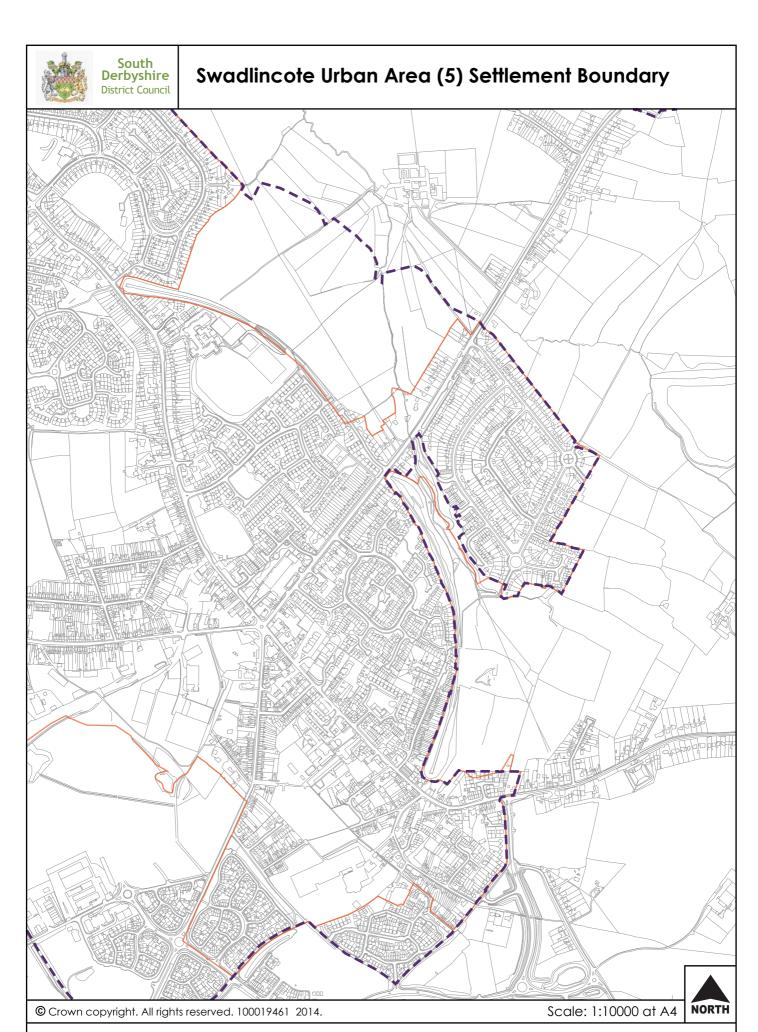
Existing Village Settlement boundary (1998 Adopted Local Plan)





## Swadlincote Urban Area (4) Settlement Boundary



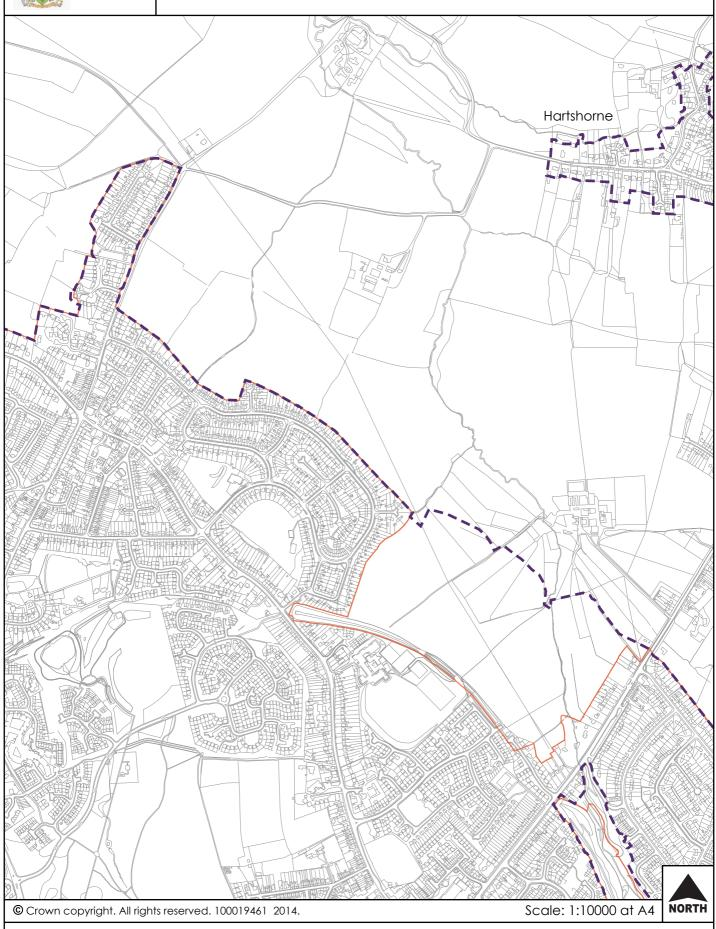


Existing Village Settlement boundary (1998 Adopted Local Plan)





## Swadlincote Urban Area (6) Settlement Boundary

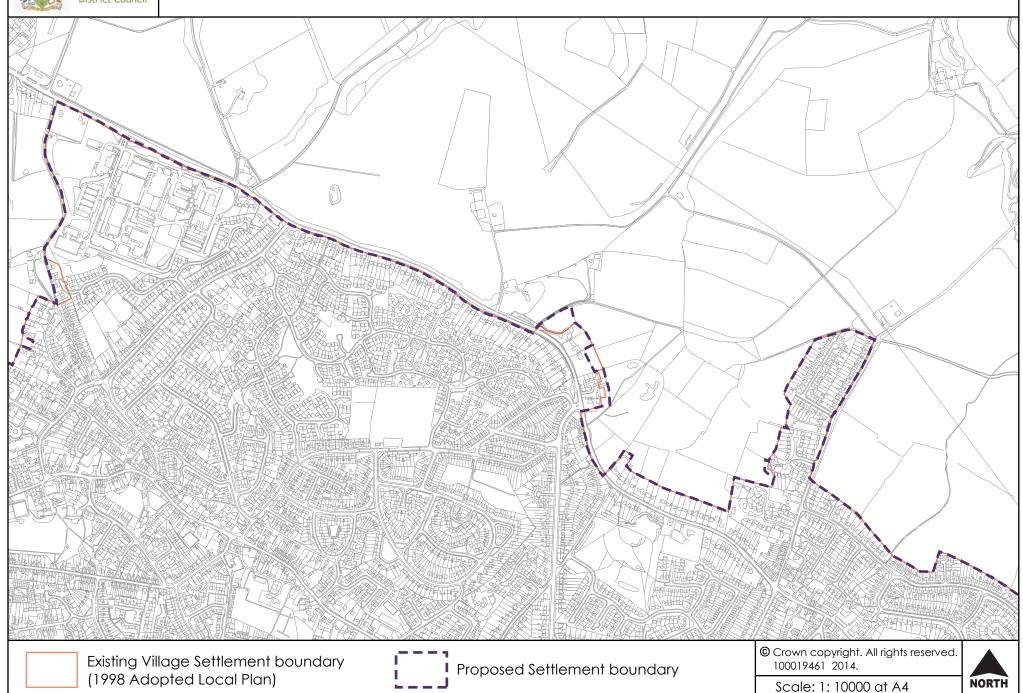


Existing Village Settlement boundary (1998 Adopted Local Plan)



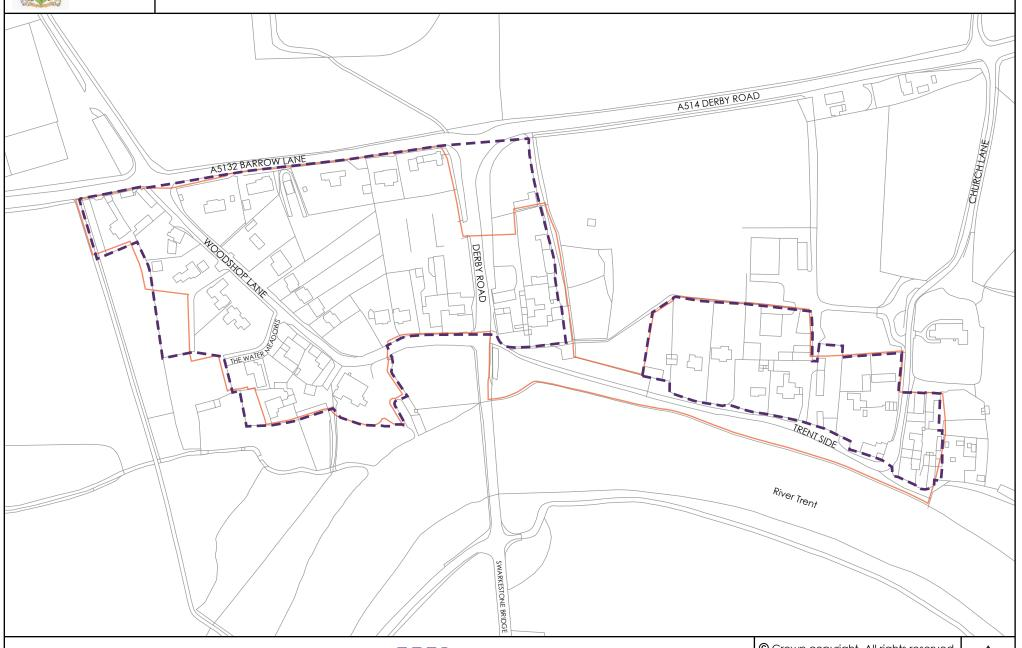


## Swadlincote Urban Area (7) Settlement Boundary





## **Swarkestone Village Settlement Boundary**



Existing Village Settlement boundary (1998 Adopted Local Plan)



Proposed Settlement boundary

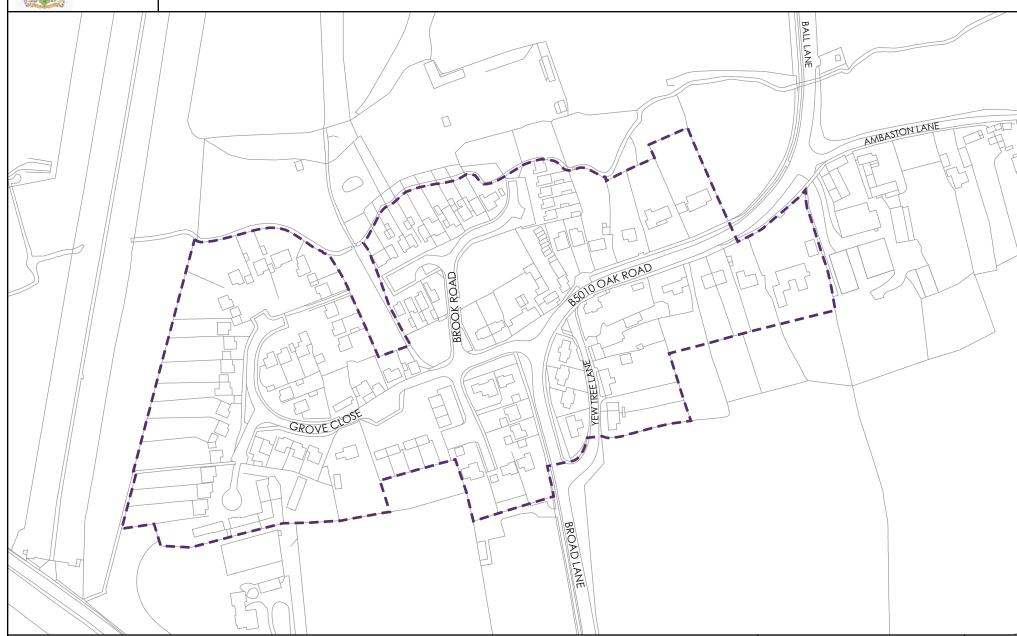
© Crown copyright. All rights reserved. 100019461 2014.

Scale: 1: 2500 at A4





## **Thulston Village Settlement Boundary**



There was no Village Settlement boundary for the village of Thulston in the 1998 Adopted Local Plan



Proposed Settlement boundary

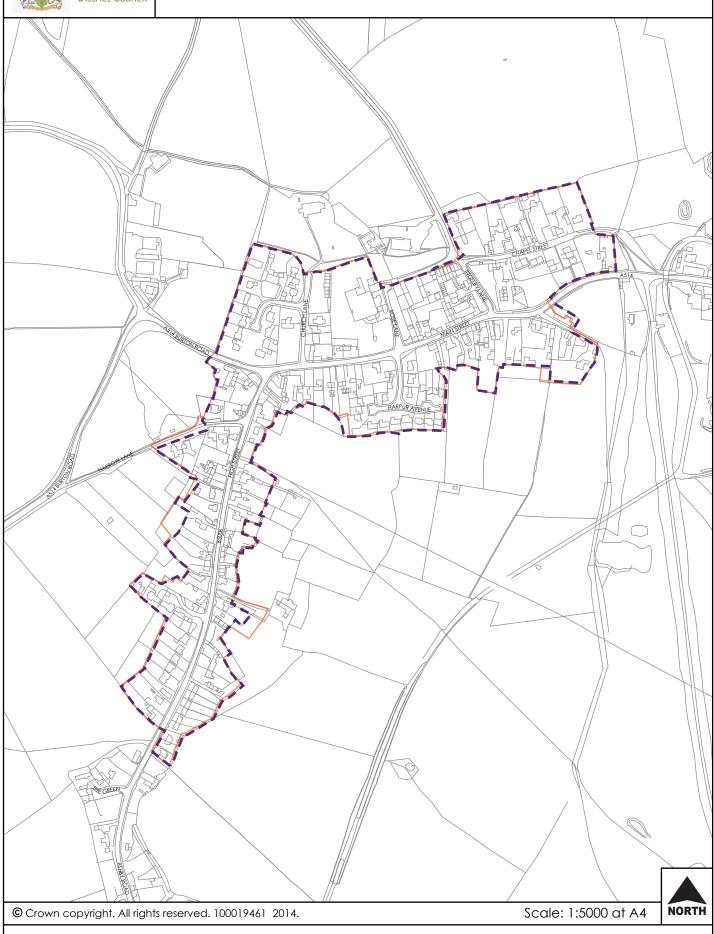
© Crown copyright. All rights reserved. 100019461 2014.

Scale: 1: 2500 at A4





## Ticknall Village Settlement Boundary

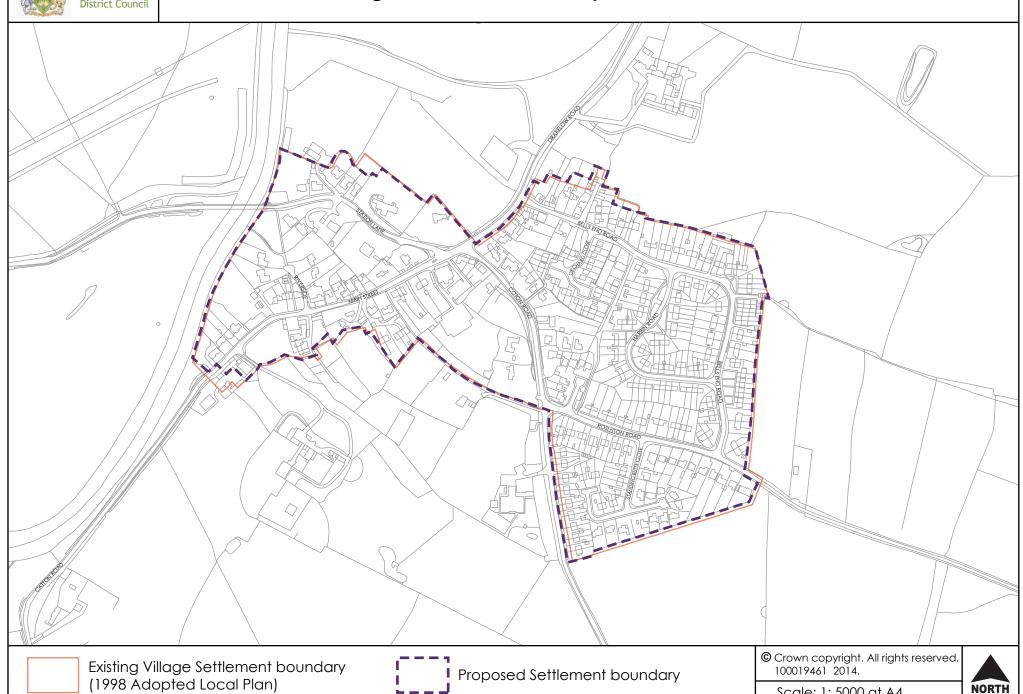


Existing Village Settlement boundary (1998 Adopted Local Plan)





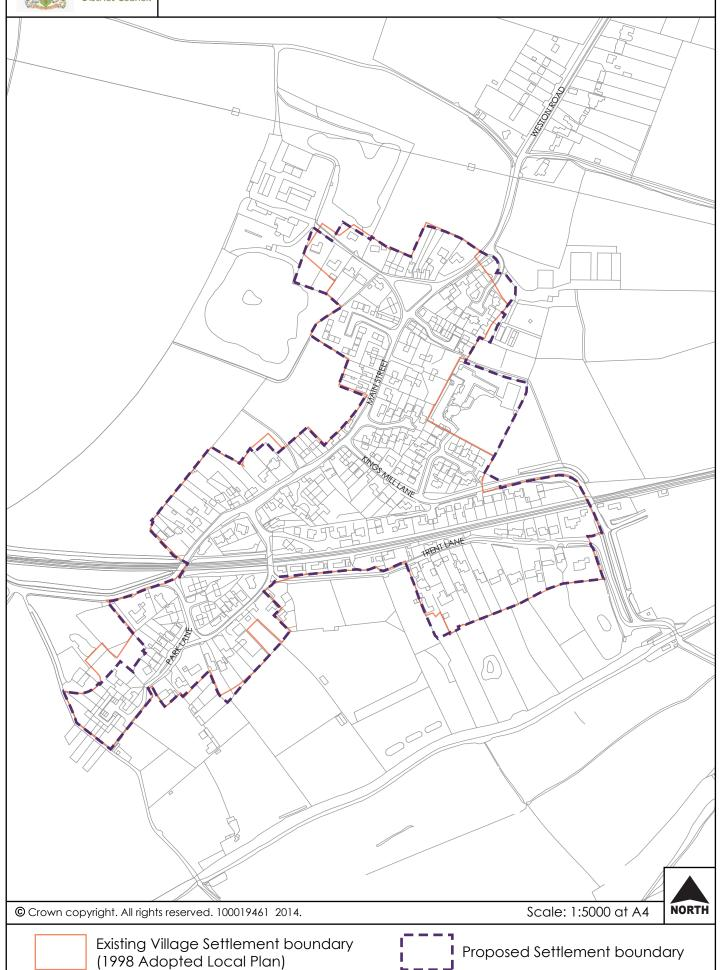
## Walton on Trent Village Settlement Boundary



Scale: 1: 5000 at A4

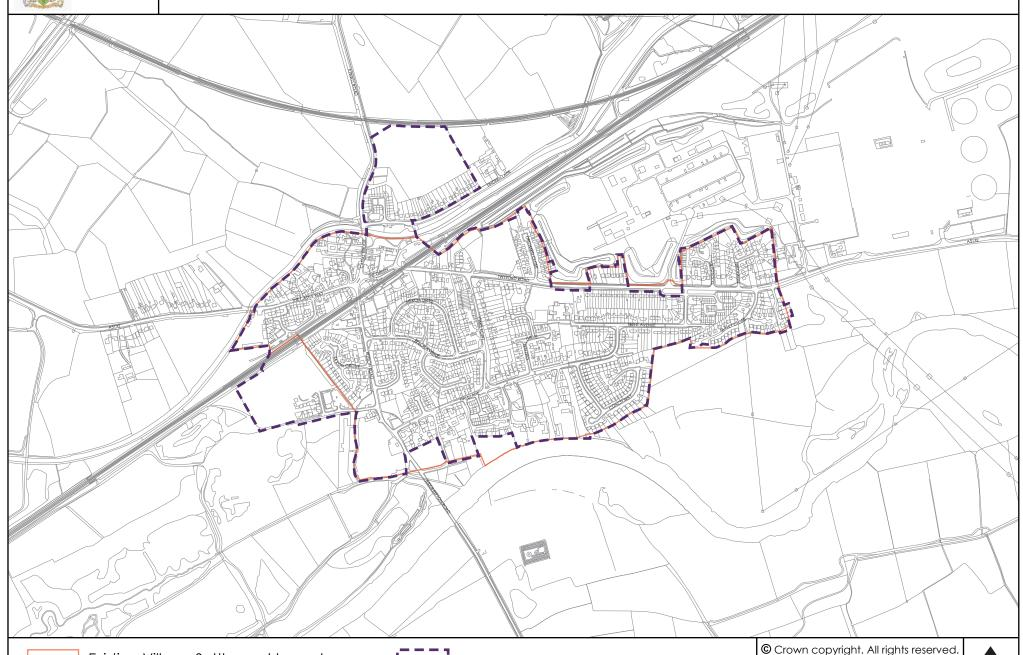


## **Weston on Trent Village Settlement Boundary**





## Willington Village Settlement Boundary



Existing Village Settlement boundary (1998 Adopted Local Plan)



© Crown copyright. All rights reserved. 100019461 2014.

Scale: 1:10000 at A4

